Mill Creek Watershed Partnership

Collaborating for the betterment of land and people

Jennifer Cary and Dr. Jake Mowrer Texas A&M AgriLife Extension Service



A STEXAS A&M GRILIFE EXTENSION



Bleiblerville Fire Hall June 27, 2017

Meeting Agenda

- Welcome and introductions
- Summary of Mill Creek Activities
- WQMPs: Review and Update

Action Items

- Water quality monitoring contract approval
- New Steering Committee Members/Ground Rules approval
- Prioritization of Implementation Activities

If time –

- Mill Creek Texas Stream Team
- Mill Creek Clean-up



Water Quality Management Plans (WQMPs)

Taylor Marburger – District Technician Austin County NRCS Office

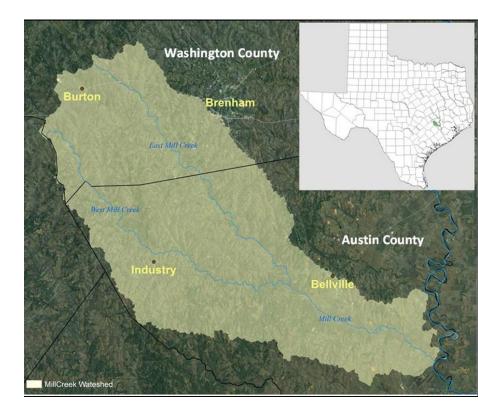






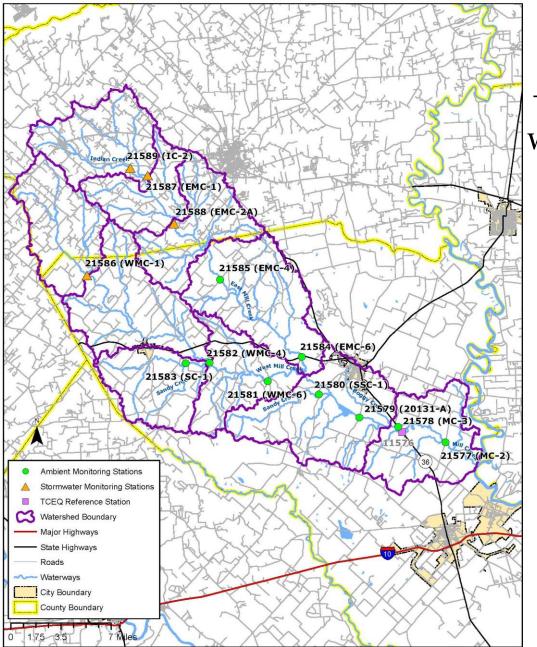
Implementation of the WPP

- Improving surface water quality
- Educational Programming
- Water quality monitoring
- Measuring success and changes to the WPP





Mill Creek Monitoring Stations



Mill Creek WPP <u>Monitoring for Development</u>

Water Quality Monitoring

9 ambient sites

-monthly from Sept 2014-June 2015

4 Storm water

-3 monitoring events at each site at some point in 10 month period



Prope	sed Monit	toring L	ocations			
-		TCEQ	-	Lon_dd	Description	
		ID				
13*	IC-2	21589	30.154482	-96.514878	Indian Creek at CR 2/Beckermann Rd, 300	
					meters south of CR 25 and 9 kilometers west of	
					Brenham.	
12*	EMC-1	21587	30.14667		East fork of Mill Creek at Indian Creek Ln/CR	
					28A, 0.75 km SW of intersection of CR 28 and	
					Indian Creek Ln.	
11*	EMC-2a	21588	30.097393		East Mill Creek at FM332, 7.5 km SW of	
					intersection of FM332 and CR 389.	
10*	WMC-1	21586	30.04692		West fork of Mill Creek at Wolfe Rd	
					approximately 3.0 km NW of intersection of FM	
					389 and Wolfe Rd.	
9	EMC-4	21585	30.039449	-96.413137	East fork Mill Creek at Bleiblerville Rd. About	
					1.5 km northwest of TCEQ station ID 20133.	Mill Creek Monitoring Stations
8	EMC-6	21584	29.959612		East fork Mill Creek at FM 159/Old Nelsonville	
					Rd, 1.5 km west of intersection of Koy Rd and	
					FM 159.	
7	SC-1	21583	29.955764		Sandy Creek at New Breman Rd approximately 5	
					km southeast of the city of Industry.	Indu cu 21589 (10-2)
6	WMC-4a				West Mill Creek at Tiemann Rd, east of Industry.	Cliss?(EMC:1)
5	WMC-6	21581	29.935733		West Fork of Mill Creek approximately 7.7 km	21588/EMC-24)
					west of the Mill Creek Rd and Kuykendall Rd	21586 (WhC-1) 21585 (EMC-5)
4	SSC-1	21580	29.921135		Sandy Creek at Mill Creek Rd 4.3KM west and	21585 [EPIG-#7]
					2.9 km south of Bellville	
3	20131-A	21579	29.89679	-96.25499	Mill Creek at FM 2429 5.13 km upstream of SH	21582 (WMG-4) 21583 (EMC-5)
					36 and 5.25 km downstream of Mill Creek Road	21583 (5C 1) 21583 (3C 1) 21583 (30 4) (55 - 1)
					at approximately 5.78 km south of the City of	21578 (20131-A) 21578 (MC-3)
					Bellville in Austin County	21572 (HC-2)
2	MC-3	21578	29.886502	-96.210053	Little Boggy Creek at Hwy 36 south of Bellville	Arrbient Monitoring Stations Stormwater Monitoring Stations
1	MC-2	21577	29.869637	-96.155232	Mill Creek at FM331, 5.7 kilometers south of	C Votersted Boundary
					Burleigh	State Highways Roads
*Targ	eted moni	toring				City Boundary
sites						County Boundary

0-175 3.91

Propos	sed Monitor	ring Loca	ations			
		ID			Description	
13*	IC-2	21589	30.154482		Indian Creek at CR 2/Beckermann Rd, 300 meters south of CR 25 and 9 kilometers west of Brenham.	
12*	EMC-1	21587	30.14667		East fork of Mill Creek at Indian Creek Ln/CR 28A, 0.75 km SW of intersection of CR 28 and Indian Creek Ln.	
11*	EMC-2a	21588	30.097393		East Mill Creek at FM332, 7.5 km SW of intersection of FM332 and CR 389.	
10*	WMC-1	21586	30.04692		West fork of Mill Creek at Wolfe Rd approximately 3.0 km NW of intersection of FM 389 and Wolfe Rd.	
9	EMC-4	21585	30.039449		East fork Mill Creek at Bleiblerville Rd. About 1.5 km northwest of TCEQ station ID 20133.	
8	EMC-6	21584	29.959612		East fork Mill Creek at FM 159/Old Nelsonville Rd, 1.5 km west of intersection of Koy Rd and FM 159.	Mill Creek Monitoring Stations
7	SC-1				Sandy Creek at New Breman Rd approximately 5 km southeast of the city of Industry.	
6	WMC-4a	21582	29.955712	96.427633	West Mill Creek at Tiemann Rd, east of Industry.	
5	WMC-6	21581	29.935733		West Fork of Mill Creek approximately 7.7 km west of the Mill Creek Rd and Kuykendall Rd	
4	SSC-1	21580	29.921135		Sandy Creek at Mill Creek Rd 4.3KM west and 2.9 km south of Bellville	(Inden cere 21589) (TC-2) 21587 (EMC-1)
3	20131-A	21579	29.89679		Mill Creek at FM 2429 5.13 km upstream of SH 36 and 5.25 km downstream of Mill Creek Road at approximately 5.78 km south of the City of Bellville in Austin County	21588 (EMC-24) 21586 (WMC-1) 21585 (EMC-3)
2	MC-3	21578	29.886502	-96.210053	Little Boggy Creek at Hwy 36 south of Bellville	
1	MC-2	21577	29.869637	-96.155232	Mill Creek at FM331, 5.7 kilometers south of Burleigh	21582 (WH0_4) 21584 (EMC-6)
*Targe sites	eted monitor	ring				21583 (SC ²) 21580 (SS ²⁻¹) 21590 (20131-A) 21579 (2

Miles

Vel.

10

50

3

1 er w

and D

Ж.

TCEQ Reference Station

CS Watershed Boundary

Major Highways

- Roads

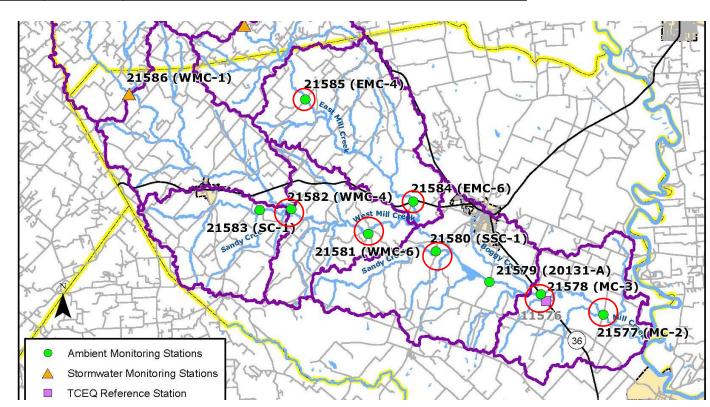
----- Waterways City Boundary County Boundary 0 1.75 3.51

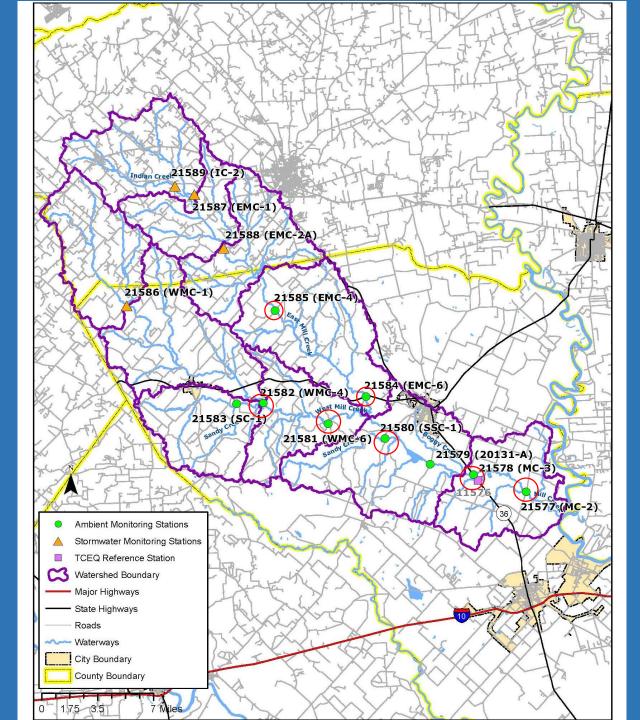
Monit	oring Locati	ions			Implementation – 2017/2018
Site	Site ID	TCEQ ID	Lat_dd	Lon_dd	Description
0		21505	20.020440	0.4.10.105	
9	EMC-4	21585	30.039449		East fork Mill Creek at Bleiblerville Rd. About 1.5 km
					northwest of TCEQ station ID 20133.
8	EMC-6	21584	29.959612	-96.320151	East fork Mill Creek at FM 159/Old Nelsonville Rd, 1.5 km
					west of intersection of Koy Rd and FM 159.
6	WMC-4a	21582	29.955712	96.427633	West Mill Creek at Tiemann Rd, east of Industry.
5	WMC-6	21581	29.935733	-96.360328	West Fork of Mill Creek approximately 7.7 km west of the
					Mill Creek Rd and Kuykendall Rd
4	SSC-1	21580	29.921135	-96.301334	Sandy Creek at Mill Creek Rd 4.3KM west and 2.9 km south
					of Bellville
2	MC-3	21578	29.886502	-96.210053	Little Boggy Creek at Hwy 36 south of Bellville
1	MC-2	21577	29.869637	-96.155232	Mill Creek at FM331, 5.7 kilometers south of Burleigh
1	MC-2	21577	29.869637	-96.155232	Mill Creek at FM331, 5.7 kilometers south of Burleigh

*Targeted monitoring sites

<u>6 Parameters</u>

- Total Nitrogen
- Total Phosphorus
- Nitrate+Nitrite
- Ammonia
- Orthophosphate
- E. coli





Agenda Items

- Ground Rules

- New Members

	<u>First</u>	Last Name	<u>Alternate</u>	<u>County</u>	Affiliation
1	Doug	Albrecht		AuCo	Landowner/Mill creek/wildlife
2	William	Amelang	Bill Eikenhorst	WaCo	WaCo Wildlife Society
3	Kenneth	Blezinger		AuCo	(AuCo) SCWD
4	George	Dillingham			Landowner/Ag Producer
5	Peggy	Felder		WaCo	City of Burton
6	Ric	Flores		AuCo	Bellville Chamber of Commerce
7	Luther	Hueske		WaCo	WaCo Commissioner
8	Shawn	Jackson		AuCo	City of Bellville
9	Robert	Luedeker			Landowner/Ag Producer
10	Doug	Marek			Landowner/Ag Producer
11	Mark	Marzahn		WaCo	(WaCo) Environmental Dept.
12	Ben	Mayberry		AuCo	Landowner Farmer/rancher
13	Frank	Monk		AuCo	Mill Creek Drainage District
14	Bobby	Rinn			AuCo Commissioner
15	Ronnie	Schulte	Ray Thaler	WaCo	(WaCo) SWCD
16	Charlie	Tallerine		AuCo	City of Industry
17	Don	Wellmann			Landowner
18	Larry	Winkelmann		WaCo	WaCo Farm Bureau

Stakeholders wishing to join

Randy	Hegermeyer	AuCo	Landowner, West Mill Creek
Diana	Kies	AuCo	Landowner
Linda	Nations		Master Naturalist/Landowner
Mary	Rinn		Bellville ISD teacher/landowner

<u>Agenda Item</u>: Shaping the Implementation of the Mill Creek WPP

Project Implementation

Table 8.1. Jurisdiction, implementation milestones, and estimated financial cost for recommended management measures.

Management				Numbe plemen		
Measure	Jurisdiction	Unit Cost		Year	Total Cost	
			1-3	4-6	7-10	
Urban Stormwater	Management Me	asures		20 10		
Pet Waste Collection Stations	Bellville, Burton, Brenham, Industry	\$620/station \$85 annual/station	6	3	3	\$17,640
Initiate Spay/Neuter Program	Bellville, Burton, Brenham, Industry	\$35,000	3			\$105,000
Comprehensive Urban Stormwater Assessment	Cities of Bellville, Burton, and Industry	\$35,000/survey	3			\$105,000
Enhance Stormwater Management Practices	Cities of Bellville, Burton, Brenham, Industry					\$105,000
Modify Stormwater Conveyance Systems	Cities of Bellville and Brenham					\$1,200,000

Project Implementation

Management				Number plemen		
Measure	Jurisdiction	Unit Cost		Year	Unit Cost	
			1-3	1-3 4-6 7-10		
Wastewater Manager	nent Measures	iđu) đ				
Wastewater Collection System Line Testing / Replacement (SSO Initiative)	Cities of Bellville, Burton, and Industry					\$14,500,000 ¹
Modifications to Lift Stations (SSO Initiative)	Cities of Bellville, Burton, and Industry	\$86,000/lift station				\$14,500,000 ¹
Expand County OSSF Education Programs	Extension	\$2,500 event	2	2	2	\$15,000
Septic System Repair	Homeowner	\$5,000/system	121	235	313	\$3,345,000
Septic System Replacement	Homeowner	\$10,000/ system	15	15	15	\$450,000
Septic System Decommissioning	Homeowner	\$2,000/system	10	15	15	\$80,000
Expand the Existing Household Hazardous Waste Programs	Austin and Washington Counties	\$12,500/event	2	3	4	\$112,500

Management				Num bei plemen		
Measure	Jurisdiction	Unit Cost		Year	Unit Cost	
			1-3	4-6	7-10	
Agricultural Manag	ement Measures					
WQMP Technician (New Position)	SWCDs	\$75,000/year ²		1		\$750,000
Water Quality Management Plans	SWCDs	\$15,000/plan	15	147	197	\$5,385,000
Non-Domestic Anin	nal and Wildlife I	Management Meas	sures			
Feral Hog Control (Existing Position)	Extension	\$75,000/year ²		1		\$750,000
Feral Hog Control (Equipment)	Extension	\$500/trap	10			\$5,000
Monitoring Compo	nent					
Targeted Water Quality Monitoring	Extension & H-GAC		1	1	1	\$650,000
Comprehensive Stream Assessment	TAMU	\$1,500/ assessment	3	3	3	\$13,500
Bacterial Source Tracking and Wildlife Surveys	TAMU				1	\$200,000

¹ Currently underway using City of Bellville funds. Total includes lift station modifications, WWTF expansion, sewer line testing/replacement/extension, construction of new water towers, and other infrastructure-related projects.

² Total includes salary and benefits (health insurance, annual/sick leave, etc.).

Project Implementation

Project Implementation

Table 8.2. Jurisdiction, implementation milestones, and estimated financial costs for outreach and education efforts.

Outreach Activity	Jurisdiction		Numb pleme Year	Total Cost		
		1-3	4-6	7-10		
Broad-Based Programs	r					
Texas Watershed Steward Training Sessions	Extension	1	1		n/a ¹	
Public School Education Program	Extension & Washington County Wildlife Society	1	1	1	\$25,000	
Mill Creek Watershed Protection Brochure and Newsletters	Extension	5	5	5	\$10,000	
Displays at Local Events	Extension/TSSWCB	6	6	6	\$3,600	
Nonpoint Source Pollution Educational Programs	Extension	3	3	4	\$100,000	
Urban Programs						
Urban Sector Nutrient Education	Extension	3	3	4	\$45,000	
Pet Waste Programs	Cities, TCEQ, Extension	3	3	4	\$35,000	
Urban Smart Growth Workshops		2				
Fats, Oil, Grease Workshops	TCEQ & Extension	2			\$20,000	
Master Gardner and Master Naturalist Programs		2	2	2		
Sports and Athletic Field Education (SAFE)	Extension	3	3	4	\$45,000	

-

555 •

Outreach Activity	Jurisdiction		Numl iplem Yea	ented	· Total Cost	
		1-3	4-6	7-10		
Wastewater Programs		10		1 10		
Advertise Septic		1				
System Online	Extension	3	3	4	\$10,000	
Training Modules					2011 11 10 10 10 10 10 10 10 10 10 10 10	•
Septic System	E-ti At' P					
Workshops and	Extension, Austin &	3	3	4	\$25,000	<i>」</i>
Assistance	Washington Counties					•
Agricultural Programs						
Soil and Water	Extension	3	3	3	\$40,000	0 (10
Testing Campaigns	Extension	3	3	3	\$40,000	Oct '18
Agriculture Nutrient	Extension	3	3	3	\$1,100	
Management Education	Extension	3	3	3	51,100	
Crop Management	Extension	3	3	3	\$1,100	
Seminars	Extension	5	5	5	51,100	
Agricultural Waste						
Pesticide Collection	TCEQ	2	3	4	\$125,000	
Days						
Livestock Grazing	Extension	3	3	3	\$1,100	
Management Education	Extension	3	3	5	51,100	
Non-Domestic Animal	and Wildlife Programs					
Feral Hog Management	Extension	2	1	2	\$40,000	1
Workshop	Extension	2	1	2	\$40,000	V
Additional Programs						
Community Stream	Extension	2	3	3	\$40,000	0 (10
Cleanup Events	Extension	2	5	5	\$40,000	Sept '18
Rainwater Harvesting						
Education/	Extension	2	1	2	\$25,000	
Demonstration						•
Post "Don't Mess With						
Texas Water" Signage	Extension	4			\$4,000	
(H.B. 451, 82 nd Legislative Session)					10	
Watershed Coordinator	Extension	-			\$950,000 ²	
Eres 1 al disease la dia TCC		CW	1			

¹ Funded through the TSSWCB through an existing CWA section 319(h) grant.
 ² Total includes salary and benefits (health insurance, annual/sick leave, etc.) and travel.

<u>Oct '16</u>:

- ✓ Volunteer meeting, Brenham ISD Outdoors
- ✓ Started Social Media
- ✓ Texas Master Naturalist Conference
- ✓ Texas Stream Team training
- ✓ Started TPWD Texas Waters Certificate

<u>Nov '16:</u>

- ✓ WaCo Wildlife Mtg
- ✓ TWA/L.A.N.D.s Quail day, Brenham ISD

<u>Dec '16</u>:

- ✓ TWA/L.A.N.D.s Deer day, Brenham ISD
- ✓ WaCo Ag conference, Information Table

<u>Jan '17</u>:

- ✓ Master Naturalist Presentation
- ✓ Master Gardener Information Table
- ✓ Introduction of District Technician

<u>Feb '17</u>:

- ✓ WaCo CEU Conference, Presentation
- ✓ Bellville Jr High S.T.E.M night
- ✓ ISEA Conference, Watershed Curriculum
- ✓ Master Gardener Presentation

<u>Mar '17:</u>

- ✓ Lions Club presentation
- ✓ Aerobic OSSF workshop
- ✓ Open Steering Committee meetings
- ✓ Mill Creek Stakeholder Meeting

<u>Apr '17</u>:

- ✓ Homeowners OSSF Workshop
- ✓ Bellville ISD, Quail Necropsy
- ✓ Brenham Elementary S.T.E.M night
- ✓ Commissioners Court, Mill Creek Cleanup
- ✓ Steering Committee meeting
- ✓ TWON (well-owners) Program

<u>May '17</u>:

- ✓ WaCo Youth Ag Day
- ✓ TWA/L.A.N.D.s Water day, Brenham ISD
- ✓ Meeting with Texas Stream Team
- $\checkmark\,$ WaCo Feral Hog Seminar, Presentation





Planned Educational Programs

- Austin County WQMP Q&A July (??)
- Lone Star Healthy Streams August (tentative)
- Youth Creek Clean up September (tentative)
- Soil Fertility Workshop November (tentative)
- Texas Watershed Stewards January

Other Available Programs

- Extension Feral Hog workshop
- Smart Growth Workshop
- Livestock Management workshop
- **o** Urban Nutrient Management
- Agricultural Nutrient Management
- Riparian Management Workshop

Possible Activities

- Mill Creek Texas Stream Team
- Pesticide Waste Collection (?)
- $\circ\,$ Soil Testing Campaign
- Pet Waste Campaign
- eLearning Module of WPP



Next Meeting

- Group discussion on selected implementation activities
 Mill Creek Clean Up
- Texas Stream Team volunteer mtg?
- <u>Future meetings</u>:
 - Steering Committee Meeting:
 - Thursday, July 27th?
 - Tuesday, August 15th?
 - General Public, quarterly:
 - Tuesday, August 19th ??





Thanks for coming!

- Questions?
- Concerns?
- We welcome your voice!

Watershed Coordinator: Jennifer Cary Texas A&M AgriLife Extension 2474 TAMU College Station, TX 77843 jcary@tamu.edu W: 979-862-8070 C: 214-908-3808

You can also reach us at:

millcreek@tamu.edu http://millcreek.tamu.edu Or follow us on Facebook, Twitter, and Instagram

